
## ANN NISBET STUDIO

PROCESS LED: ARCHITECTURE DESIGN RESEARCH

# 272 CARRADALE SHOREBASE: FEASIBILITY STUDY



Masterplan for the development of Carradale shorebase – incorporating a new manager's office and separate support building for MOWI Scotland Limited.

November, 2022

## CARRADALE HARBOUR Contents



Carradale Bay

#### RESEARCH 03

04	Initial Information
05	Location
06	History of Site: Development of Site from 1869 to Prese
08	Historic Context: Development of Site from 1869 to Pre-
12	Kintyre Peninsula: Surrounding Prominent Harbours alo
13	Local Characteristics: Harbours along the Argyll/ Kinty
14	Carradale Harbour: Current Harbour Layout
15	Site: Documented observations of the Site
16	Diagrams: Documented observations of the Site

#### PROPOSED DESIGN 20

21	Carradale Harbour: Proposed Masterplan Layout
23	Carradale Harbour: Proposed Managers Office
24	Carradale Harbour: Proposed Support Building
25	Visual 1: View from Harbour
26	Visual 2: View to East Shoreside from West Shoreside
27	Visual 3: View of Proposed East Shoreside Developme
28	Carradale Harbour: Placemaking
29	Carradale Harbour: Coastal Harbour Characteristics
30	Carradale Harbour: Design Key Points
31	Proposed Material Options Study
33	West Harbour Shoreside
34	West Harbour Shoreside: Community Suggestions
2.6	<u> ΠΕΥΕΙ ΟΡΜΕΝΤ</u>
36	

77	Masterplan Options
37	

- Support Building Options 45
- Managers Office Options 48

Address: Studio 4–2, 996 Pollokshaws Road, Queens Park, Glasgow, G41 2HA Tel: 0141 632 0351 Web: www.annnisbet.com Email: studio@annnisbet.com AllRights Reserved. All information remains the property of the Architect. It can not be used or reproduced without the written permission of Ann Nisbet Ltd. Document produced by Ann Nisbet Ltd. Registered Office: 27 Ingram Street, Glasgow, G1 1HA. Registration Number: 456443.


sent Day resent Day long the ArgyII/ Kintyre Peninsula tyre Peninsula

nent - Office and Gable of Support Building

RESEARCH

\_\_\_\_

## CARRADALE HARBOUR Initial Information



Carradale Harbour

### MOWI SCOTLAND LTD

Mowi Scotland Ltd. is part of the Mowi group and is the largest supplier of farm raised salmon in the United Kingdom employing 1,450 people at locations across Scotland.

Mowi's Carradale fish farm was first established in 2010 and is serviced from a small portacabin structure located to the west of Carradale harbour on Shore Road ('The Red Shed'). A proposal for a new fish farm in North Kilbrannan Sound is presently being developed which would also be serviced from Carradale. The existing shorebase facilities at Carradale are however not suitable for the current level of operations and planned future operational needs.

To ensure the harbour remains viable for current and future business and community activities, the company is looking to purchase land in Carradale Harbour with a view to upgrade and improve the shorebase centre with a design that aligns with the characteristics and identity of the harbours maritime setting.

The shorebase redevelopment proposals will incorporate provision for a Manager's Office and a separate support building which includes store, garage and welfare staff facilities. In parallel to the shorebase redevelopment proposal, a new pontoon is proposed for the harbour for Mowi personnel vessels which will be operated on a shared community use basis

## ARCHITECT

Mowi has appointed award winning Architecture Practice Ann Nisbet Studio to design a focused masterplan for the shorebase redevelopment, providing an indicative conceptual layout of its future potential; due to their experience of working in sensitive sites in rural Scotland.

The practice specialises in coastal and rural architecture and Director Ann Nisbet has over fourteen years of experience designing buildings in the rural landscape. The studio has a strong interest in creating contemporary buildings that reference the inherent characteristics of the place, reinforcing and strengthening the local identity through buildings that create a sense of place both on the immediate site and the wider landscape. The studio has worked with rural and island communities, developing successful community engagement projects and installations.

This approach has earned the studio several awards for their rural housing projects including; a Scottish Quality in Planning Award for Placemaking with North Ayrshire Council, a Saltire Society Housing Award, RIAS Award and a RIBA National Award. The studio has a rural house, 'Newhouse of Auchengree', shortlisted for the RIBA House of the Year Award and the Andrew Doolan Award for best building in Scotland.

Their buildings, although undeniably contemporary, are grounded in context and are designed to reflect and enhance both the immediate site and the wider landscape.

## CARRADALE HARBOUR Location



Carradale coastline. Carradale harbour in the distance.

## LOCATION

Site: Carradale Harbour, Carradale, Kintyre, PA28 6SQ

Easting: 181966 Northing: 638637

Carradale is a village on the east side of the Kintyre peninsula, which lies on Scotland's west coast. The harbour overlooks the Kilbrannan Sound and the west coast of the Isle of Arran. The gulf stream creates a milder climate in this area compared with regions in the east of Scotland.

Carradale is situated approximately 11 miles northeast of Campbeltown and 25 miles south of Tarbert, on the B842 road.

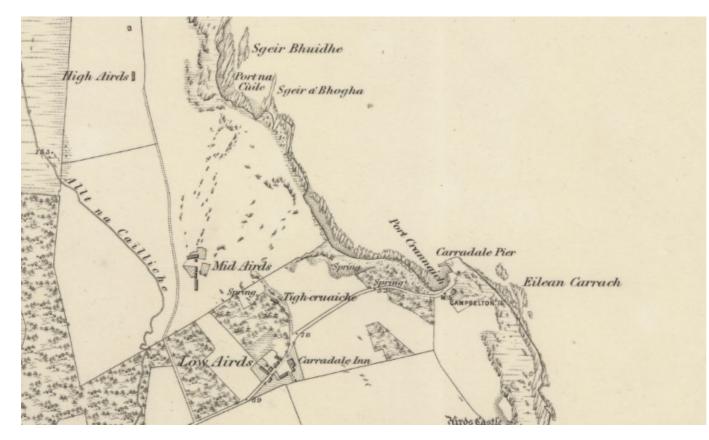
Carradale is home to around 400 residents. Carradale itself is a lightly fragmented settlement, which can be viewed as having a number of distinct parts. The main coast road passes through Bridgend, where the petrol station, police station, a restaurant and the Parish Church are situated. Following the B879 towards the rest of the village, takes you past the Carradale heritage centre, access to Carradale House and Carradale Bay. The B879 carries on further for another mile and a half. There is a village shop, post office, several hotels, a well-loved community hall and the residential focus of the village. Eventually the road brings you to a steep descent down to Carradale Harbour.

Carradale Harbour is small and well sheltered. It has always had a strong connection with the fishing industry. There is a small fleet of fishing boats that use the harbour. The east shoreside has become quite dilapidated with redundant buildings and abandoned scrap metal left to rust. The west shoreside consists of a large area of hardstanding currently used as car parking. There is a fishermen's storage area, public toilets, Mowi's current premises, and a slipway currently located here.

Carradale bay is a popular beach location for tourists and is home to a camping and caravan site. Another beautiful bay is situated at Port Righ, which faces east across Kilbrannan Sound. The sandy beaches, forest walks and small golf course make the area an attractive tourist location. It is not uncommon to see seals, elder ducks and occasionally basking sharks and dolphins outside the harbour in the Kilbrannan Sound from time to time

## CARRADALE HARBOUR

History of Site: Development of Site from 1869 to Present Day



Site: 1869 OS Map 6inch 1st Edition

The above map shows Carradale with few buildings situated close to the pier, and the presence of domestic buildings close towards Tighcruaiche and Low Airds. In this area Carradale Inn can be seen as established on the map, a symbol of Carradale's development into a holiday area for workers and families. Forestry along the coast is visible in these early maps of the coastline



Present Day Site

Present day map highlights the development that Carradale has experienced since the 19th century. The pier area has become more populated with family homes, and the pier itself has been extended and visibly modernised. A symbol for the economic development of the area. The curved, elongated pier seen in this map was the first iron pier to be built in Scotland.

## CARRADALE HARBOUR

#### History of Site: Development of Site from 1869 to Present Day



Site: 1924 OS Map 6inch 2nd Edition

## HISTORIC CONTEXT

Traces of early human settlement are etched into the Carradale coastline from the Neolithic Period. The fertile glens attracted new migrations of people, who settled and formed small communities. Carradale has a long history of community settlement, evident through a discovered fort at Carradale Port from the Iron Age period, a chambered cairn at Brackley from the Neolithic period, and a Bronze Age burial cist in the field at Grogport.

Crofting and fishing were Carradale's predominant economies in the 17th and 18th centuries. 19th century industrial development introduced the steam ship which created heavy traffic of ships travelling from Campbeltown to Glasgow and stopping at Carradale's port. Carradale's first pier was built in 1858 due to the thriving herring industry. With the development of the pier, holiday culture arrived. Consequently, as a quaint port village, Carradale experienced in the 1860s the development of holiday commercialism and an annual return of high foot fall. Several hotels became established in the village and many families returned to the area every year for their annual holiday.

The building of a new iron pier in 1870, the first in Scotland, allowed Steamer ships to call into Carradale Harbour regularly. A pier master would regularly issue gale warnings to passing ships. There was also a mercury-filled barometer in the pier's waiting room which warned of any impending storms.

In present day Carradale, there is now only a small fishing fleet that regularly uses the harbour, catching primarily langoustines and shellfish. The harbour also provides shelter to the vessels servicing the salmon farm which is situated north of Carradale. The original pier waiting room building, laterally a shop, is now derelict and the remains of an old boat store on the harbour front can be seen.

## CARRADALE HARBOUR

Historic Context: Development of Site from 1869 to Present Day



1892

Row of cottages fronting road above rocky bay, with harbour and pier on promontory; sailing boat off coast; hills beyond.



1938

Argyll. The Pier, Carradale

November 1955 Carradale, Argyll. Pierhead,

Address: Studio 4–2, 996 Pollokshaws Road, Queens Park, Glasgow, G41 2HA Tel: 0141 632 0351 Web: www.annnisbet.com Email: studio@annnisbet.com AllRights Reserved. All information remains the property of the Architect. It can not be used or reproduced without the written permission of Ann Nisbet Ltd. Document produced by Ann Nisbet Ltd. Registered Office: 27 Ingram Street, Glasgow, G1 1HA. Registration Number: 456443.



## CARRADALE HARBOUR

Historic Context: Development of Site from 1869 to Present Day



June 1960


Circular harbour with pebble beach and thick stone wall with fishing boats moored to wharf; stone harbour master building. Boats drawn up on beach and lorries parked by buildings. Hills in distance.



June 1960

Boats drawn up on beach and lorries parked by buildings


## CARRADALE HARBOUR



1938

Argyll. The Pier, Carradale

## CARRADALE HARBOUR Historic Context: Development of Site from 1869 to Present Day

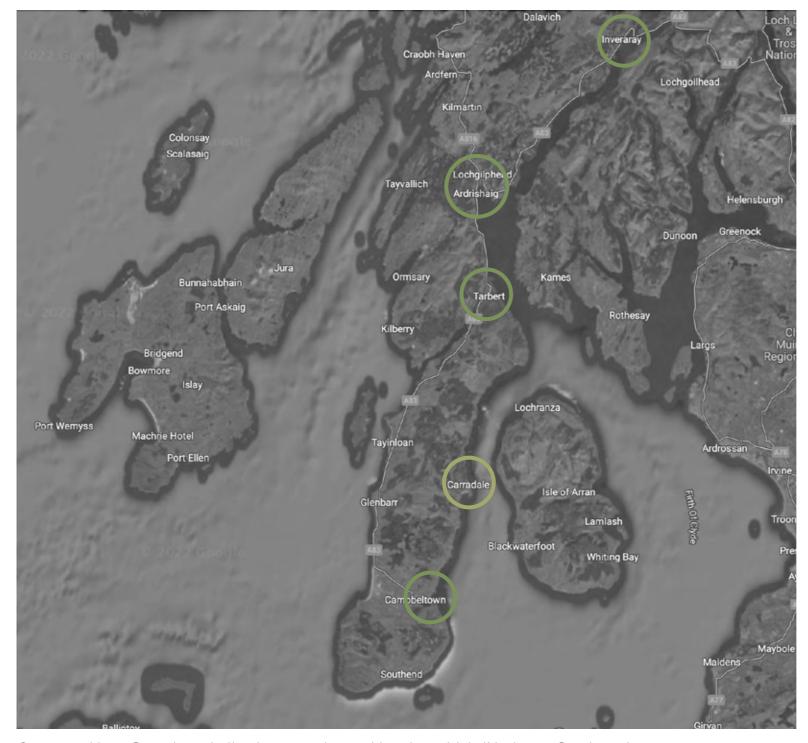


Carradale Harbour



Carradale Pier with Gale warning mast

## KINTYRE PENINSULA



Surrounding Prominent Harbours along the Argyll/ Kintyre Peninsula Kintrye peninsula stretches vertically around 30 miles along the western coast of mainland Scotland. Along its coastline, from Argyll and Bute, there are a number of historical, prominent harbours beginning at Inverary to Campeltown:

Inverary | Ardrishaig | Tarbert | Carradale | Campbeltown

## KINTYRE PENINSULA

Local Characteristics: Harbours along the Argyll/ Kintyre Peninsula









Carradale




Ardrishaig




Tarbert

Carradale









Іпvегагау

CARRADALE HARBOUR Current Harbour Layout



Ν.Τ.S

Address: Studio 4–2, 996 Pollokshaws Road, Queens Park, Glasgow, G41 2HA Tel: 0141 632 0351 Web: www.annnisbet.com Email: studio@annnisbet.com All Rights Reserved. All information remains the property of the Architect. It can not be used or reproduced without the written permission of Ann Nisbet Ltd. Document produced by Ann Nisbet Ltd. Registered Office: 27 Ingram Street, Glasgow, G1 1HA. Registration Number: 456443.


## CARRADALE HARBOUR

the site.

Site: Documented observations of the Site



Derelict delapidated building, debris, abandoned cars and scrap metal piled across



Existing East Shoreside Pier



Existing Buildings Delapidated, derelict building at prominent harbour position on site. This building is one of the oldest buildings in Carradale Harbour.



Approach to East Shoreside Boats, portacabins and debris on approach to entrance to site.



View to West Shoreside. Small Bay at Carradale Harbour. Proposed site of new pontoon. Mowi's current premises in background ('red shed')



View to East Views of the west of the Isle of Arran from the site.





## CARRADALE HARBOUR

#### Diagrams: Documented observations of the Site



#### Current Mowi Premises

Mowi presently services its Carradale fish farm from a small portacabin structure on Shore Road. The diagram above shows the existing location of the Mowi premises on the West Shoreside Harbour. The current facilities are not suitable for current operations and planned future operational needs.



### Current West Shoreside Harbour Layout

This area consists of the current fisherman's store, a car park, and an area of sheds and storage space. Mowi's current premises are located within the sheds and storage area highlighted in the above diagram.



The east shoreside harbour consists of a series of dilapidated buildings, reminiscent of Carradale's harbour history. These consist of a depot and pier house, alongside the existing delapidated east harbour store building.

farming operations.

The shorebase redevelopment proposals will incorporate provision for a Manager's Office and a separate support building.

Current East Shoreside Harbour Layout

Mowi is looking to redevelop the East Shoreside Harbour area to construct a modern, purpose built shorebase to provide support services to Mowi's local fish

## CARRADALE HARBOUR

Diagrams: Documented observations of the Site



Residential Buildings

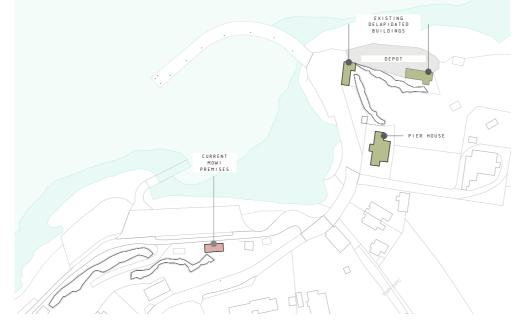
As seen through the historical maps, present day Carradale reflects a development of domestic houses and rising local population. The diagram above highlights residential buildings surrounding the harbour today. Oldest Buildings on Site

The existing harbour buildings reflect a long history of Carradale, but they range from different periods. The northeast buildings on site are present on maps dating from the late 1860s. These are the oldest on site. East on the site, one building is present on the late 1890s map, alongside other buildings running alongside the coastline towards the west shoreside harbour. Residential buildings then began to appear far more, seen in the mustard-coloured buildings, which are present on maps dating from 1915.



## CARRADALE HARBOUR

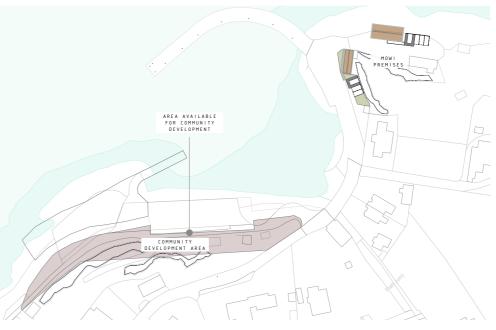
Diagrams: Documented observations of the Site



CURRENT SHORESIDE LAYOUT

The current Mowi premises is located on the West Shoreside Harbour, close to public amenities and an existing carpark. The East Shoreside Harbour, shown here, consists of dilapidated buildings and a depot area.

It is proposed that the form and massing of the dilapidated building on the harbour front (laterally used as a shop) is to be kept and utilised as part of the proposed east shoreside development, maintaining the connection with the harbour.

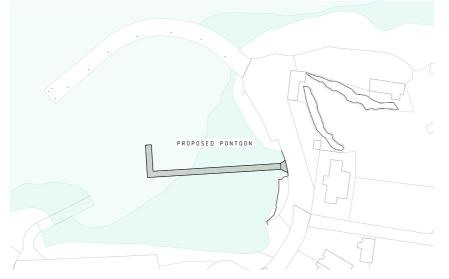


## Proposed Future Plans of Commercial and Community Areas

The proposal aims to relocate the Mowi premises to the East Shoreside Harbour, alongside public-friendly landscaping and carparking cohesive with its natural environment. This will allow the West Shoreside Harbour to open, providing an opportunity for community development where amenities and facilities can be established to cater for locals and visitors. The proposal aims to reinvigorate the high energy Carradale harbour has experienced throughout its history - ensuring that both East and West Shoresides perpetuate the local heritage embedded in Carradale.

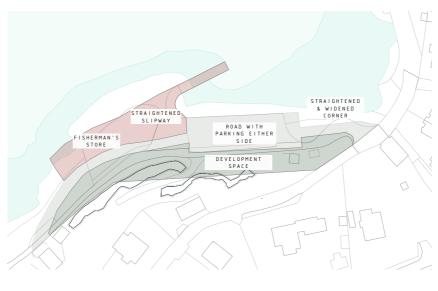
## CARRADALE HARBOUR

Diagrams: Documented observations of the Site



Proposed Pontoon

A new pontoon is proposed to be located off the East Shoreside Harbour where boat owners and fishermen can park, organise, and provide maintenance for their boats. This area has potential to be used by local pedestrians and guest visitors, and will provide a traditional and pleasing aesthetic to the harbour.



### Proposed West Shoreside Harbour Layout

The area south of the carpark, originally the location of the Mowi premises will become a development area, allowing the opportunity for community amenities and facilities to be established. It is proposed that the slipway is straightened to allow easier access for fishermen to the fisherman's store. The carpark is proposed to also be straightened and the road re-routed so that organised parking can be further maintained and meet parking expectations for rising footfall. Releasing the land used by the current Mowi shorebase building will support the community's aspirations for developing the west harbour side area of Carradale.



It is proposed that the existing East Harbour Store building on the East Harbour site is reiterated through the new building, in form and scale to provide a new use: a relocated office space for the Mowi premises. Additionally, a warehouse with parking and surrounding landscape is proposed which reflects the existing harbour aesthetic and history. This proposal aims to harmonise with the surrounding landscape and Carradale environment, while providing a refreshed use of public and private spaces on the site.

# PROPOSED DESIGNS

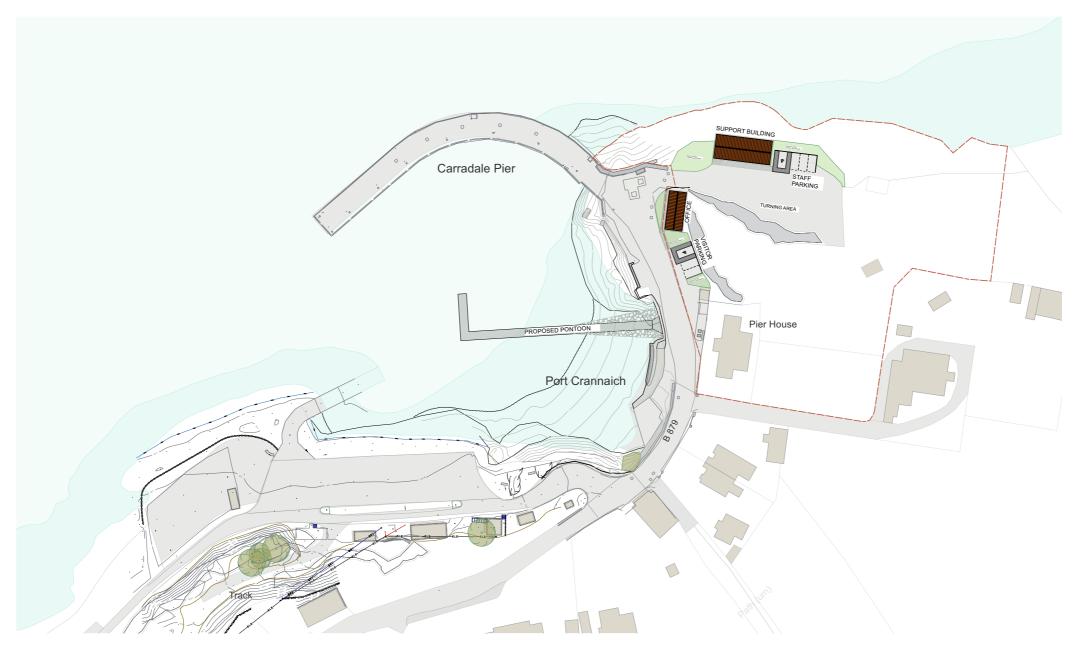
\_\_\_\_

Preferred masterplan option and building layouts at this stage pending further community consultation.

Further design options are presented in the following Development section

## CARRADALE HARBOUR

Proposed Masterplan Layout

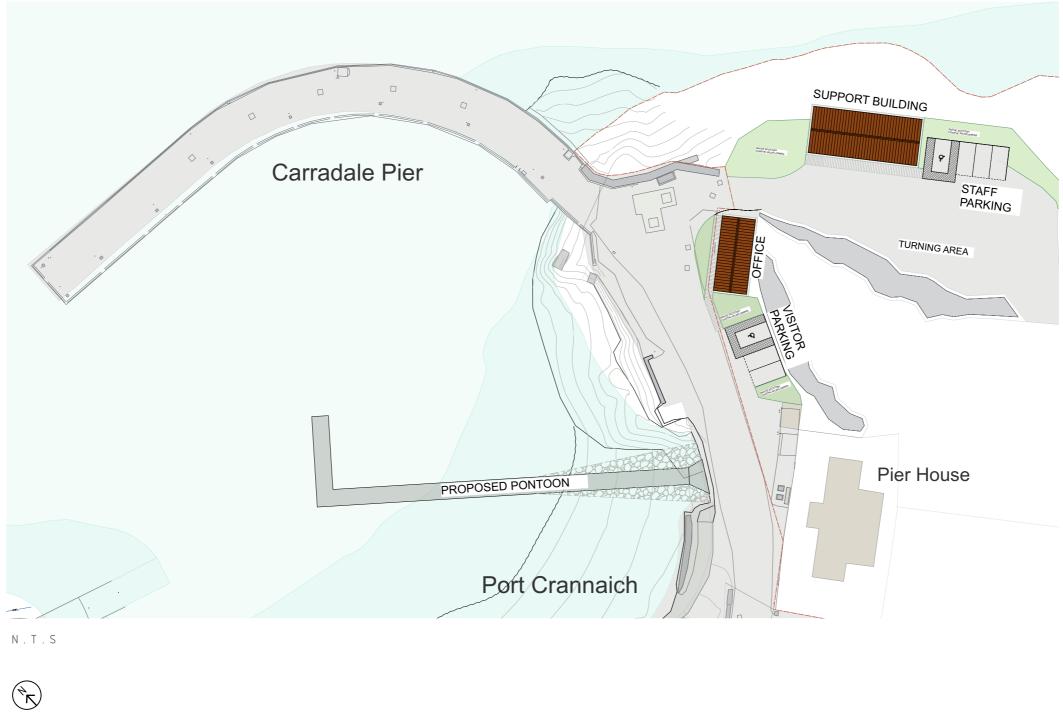


N . T . S



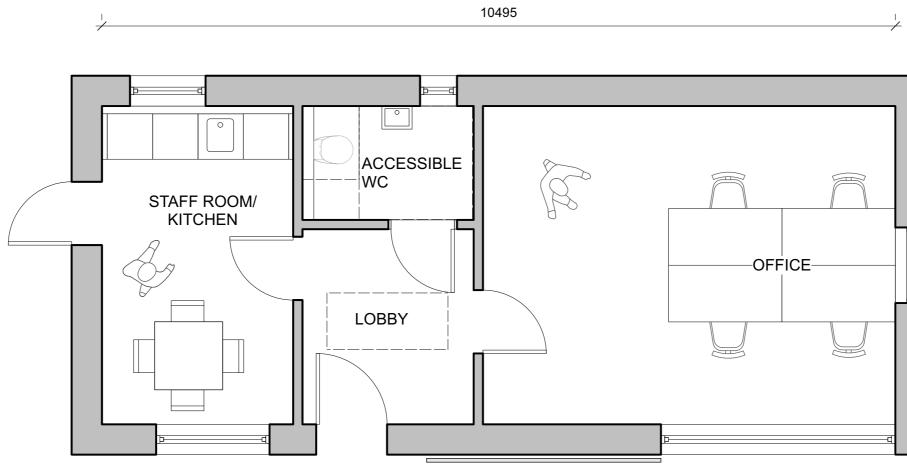
CARRADALE HARBOUR

Proposed Masterplan Layout



CARRADALE HARBOUR

Proposed Managers Office

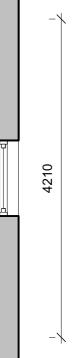


SLIDING SHUTTER

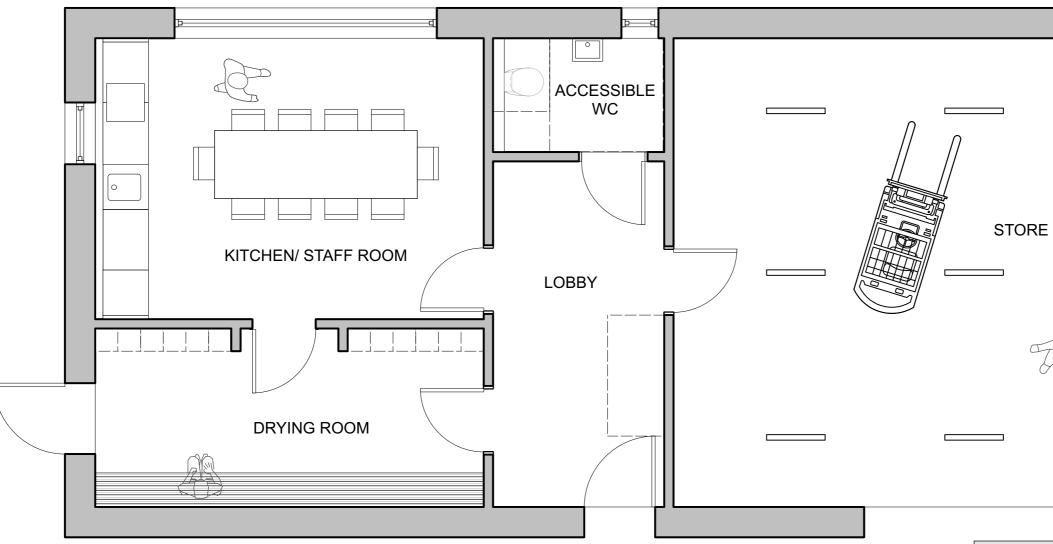
1:50 @ A 3

Total Area: 44.18sqm

Office: 22.47sqm Lobby: 5.85sqm Staff Room/Kitchen: 10.65sqm Accessible WC: 3.41sqm



CARRADALE HARBOUR Proposed Support Building



1:50 @ A 3

Total Area: 96.72sqm

Store: 49.3sqm Staff Room/Kitchen: 19.10sqm Drying Room: 12.13sqm Lobby: 10.36sqm Accessible WC: 3,41sqm

Ŋ	

## CARRADALE HARBOUR


Visual 1: View from Harbour



Address: Studio 4–2, 996 Pollokshaws Road, Queens Park, Glasgow, G41 2HA Tel: 0141 632 0351 Web: www.annnisbet.com Email: studio@annnisbet.com All Rights Reserved. All information remains the property of the Architect. It can not be used or reproduced without the written permission of Ann Nisbet Ltd. Document produced by Ann Nisbet Ltd. Registered Office: 27 Ingram Street, Glasgow, G1 1HA. Registration Number: 456443.

## CARRADALE HARBOUR

Visual 2: View to East Shoreside from West Shoreside



Address: Studio 4–2, 996 Pollokshaws Road, Queens Park, Glasgow, G41 2HA Tel: 0141 632 0351 Web: www.annnisbet.com Email: studio@annnisbet.com All Rights Reserved. All information remains the property of the Architect. It can not be used or reproduced without the written permission of Ann Nisbet Ltd. Document produced by Ann Nisbet Ltd. Registered Office: 27 Ingram Street, Glasgow, G1 1HA. Registration Number: 456443.

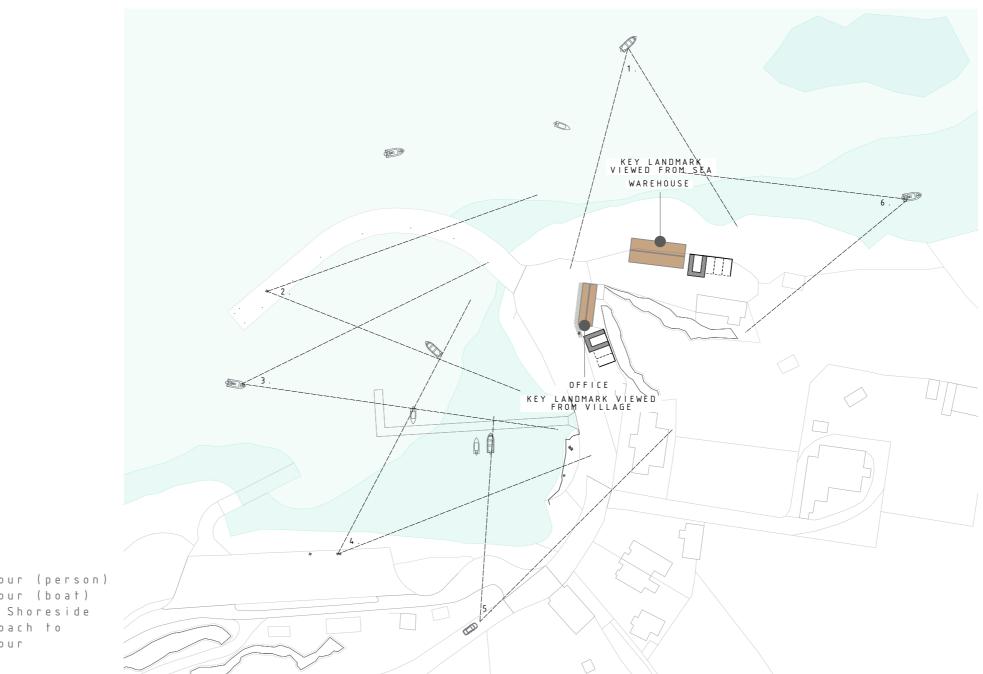
## CARRADALE HARBOUR

Visual 3: View of Proposed East Shoreside Development - Office and Gable of Support Building



Address: Studio 4–2, 996 Pollokshaws Road, Queens Park, Glasgow, G41 2HA Tel: 0141 632 0351 Web: www.annnisbet.com Email: studio@annnisbet.com All Rights Reserved. All information remains the property of the Architect. It can not be used or reproduced without the written permission of Ann Nisbet Ltd.
Document produced by Ann Nisbet Ltd. Registered Office: 27 Ingram Street, Glasgow, G1 1HA. Registration Number: 456443.

CARRADALE HARBOUR Placemaking



2. View from Harbour (person) 3. View from Harbour (boat) 4. View from West Shoreside 5. View from Approach to Carradale Harbour 6. View from Sea

1. View from Sea

## CARRADALE HARBOUR Coastal Harbour Characteristics

1. 2. \_ 3. 4 5. \_


- 1. High level window references high level gable recess in existing harbour building
- 2. Robust cladding materials characteristic of coastal industrial buildings
- 3. Form and Proportions reference the existing harbour building
- 4. Perforated 'Storm' Shutter reflects characteristics of coastal industrial architecture
- 5. Combination of large and small openings references coastal architecture





CARRADALE HARBOUR Design Key Points

- Mowi Office Building located in prominent harbour position (on the footprint of the existing harbour building)
- 2. Staff parking hidden from main harbour view
- 3. Mowi Office with large window looks out onto the Harbour and Pontoon activating the harbour and providing a focal point
- 4. Mowi Office windows overlook access into Support Building yard – for added security
- 5. Key Marker elevation viewed from sea
- 6. Key Marker gable elevation viewed from pier/ sea
- 7. Side access from office to Support Building
- 8. Key Marker elevation viewed from west harbour/ pier
- 9. Key Marker gable elevation viewed from approach to harbour referencing the existing harbour building
- 10. Area for visitor parking



## CARRADALE HARBOUR Proposed Material Options Study



Red Corrugated Metal Cladding Perforated Metal Shutter

Timber Rainscreen Cladding Perforated Metal Shutter

Perforated Metal Shutter



Black Corrugated Metal Cladding

## CARRADALE HARBOUR Proposed Material Options Study



Red Corrugated Metal Cladding



Red Corrugated Metal Cladding Black Corrugated Metal Cladding



Timber Rainscreen Cladding

Black Corrugated Metal Cladding

CARRADALE HARBOUR West Harbour Shoreside



- Land released from the current Mowi premises location will support the community's aspirations for developing the west harbour shoreside area of Carradale
- 2. West Harbour Shoreside

CARRADALE HARBOUR

West Harbour Shoreside - Community Suggestions

The relocation of Mowi from the west harbour will open up opportunities for the community to explore many ideas or facilities that will meet the needs of the community, local businesses and visitors.

There are many possibilities, some which we have listed over the next few pages:

A HUB FOR GROWING BUSINESSES AND ACTIVITIES ON THE WATER

- Develop opportunities for business growth and creation by creating new units, providing scope for new and existing small and medium sized businesses to expand
- Bring together information about existing services, events and • experiences along the Kintyre Peninsula

### A SEASBIRD/ SEALIFE SPOTTING HUB

- Exhibition and education facilities to give opportunities for delivering a programme of events and activities.
- A hub for education, conservation and research activities.
- Provide opportunities/ information points for visitors and local communities to watch for whales, dolphins and porpoises.
- A programme of training events, community workshops and school field trips could be established
- Connect into the Hebridean Whale Trail



Seals at Machrihanish, David , Paterson, Visit Kintyre



Scottish Seabird Centre





tarbert Facilities

Address: Studio 4–2, 996 Pollokshaws Road, Queens Park, Glasgow, G41 2HA Tel: 0141 632 0351 Web: www.annnisbet.com Email: studio@annnisbet.com All Rights Reserved. All information remains the property of the Architect. It can not be used or reproduced without the written permission of Ann Nisbet Ltd. Document produced by Ann Nisbet Ltd. Registered Office: 27 Ingram Street, Glasgow, G1 1HA. Registration Number: 456443.



CARRADALE HARBOUR

West Harbour Shoreside - Community Suggestions

#### DESTINATION HUB - QUALITY VISITOR FACING FACILITIES

- Visitor Information centre, visitor interpretation, a café/ restaurant and tourist focused retail zone
- Improve the visitor experience by improving the toilet block, parking facilities, signage (for walks and map of village)
- Community Bicycle hire/ bike maintenance facilities
- Local ice cream stall
- New information panels on the historic context of the harbour
- Facilitate the introduction of a tourist taxi boat service
- Improve access to the sea for water-based activities and recreation
- Connecting to coastal paths/ cycle routes

#### ENHANCED INFRASTRUCTURE AND FACILITIES

- Improve the offering and opportunities for sailors, tourists, business and community groups
- Encourage greater recreational use, eg. Fishing, water sports, wildlife excursions, attract visitors from larger vessels
- Infrastructure and facilities for a watersports programme
- Provision of a modern fit-for-purpose changing facility building providing toilets, showers, laundry facilities, drying facilities and baby changing facilities with all areas being fully accessible
- Improved facilities will provide for a modern up-to-date service • for all users, including visitors, sailors, kayakers, campers, walkers, local fishermen and residents, meeting current and future demand as well as supporting local sporting events.



Kintyre Way





Lobster Shack, North Berwick





Three Islands Seabird Seafari – Helen Pugh

DEVELOPMENT

\_\_\_\_\_

## CARRADALE HARBOUR Masterplan Option 1



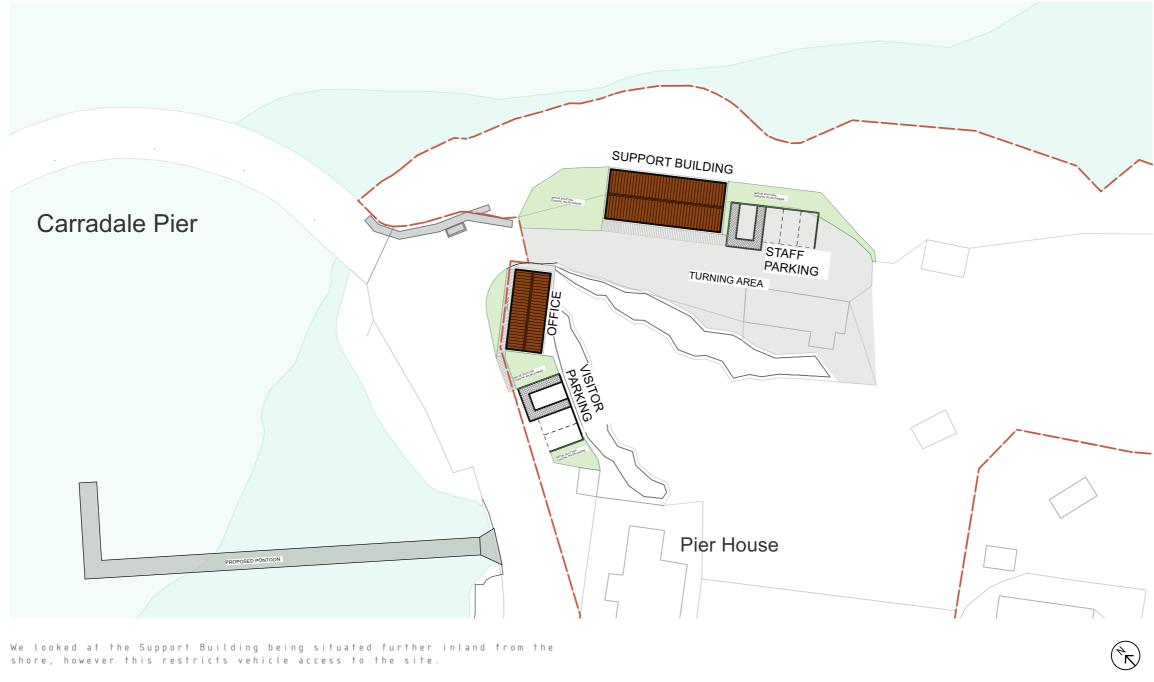
Opportunities to further expand and develop the site in the future. The Support Building is pushed closer to the shore to allow for easier vehicle access to the site.

CARRADALE HARBOUR Masterplan Option 2

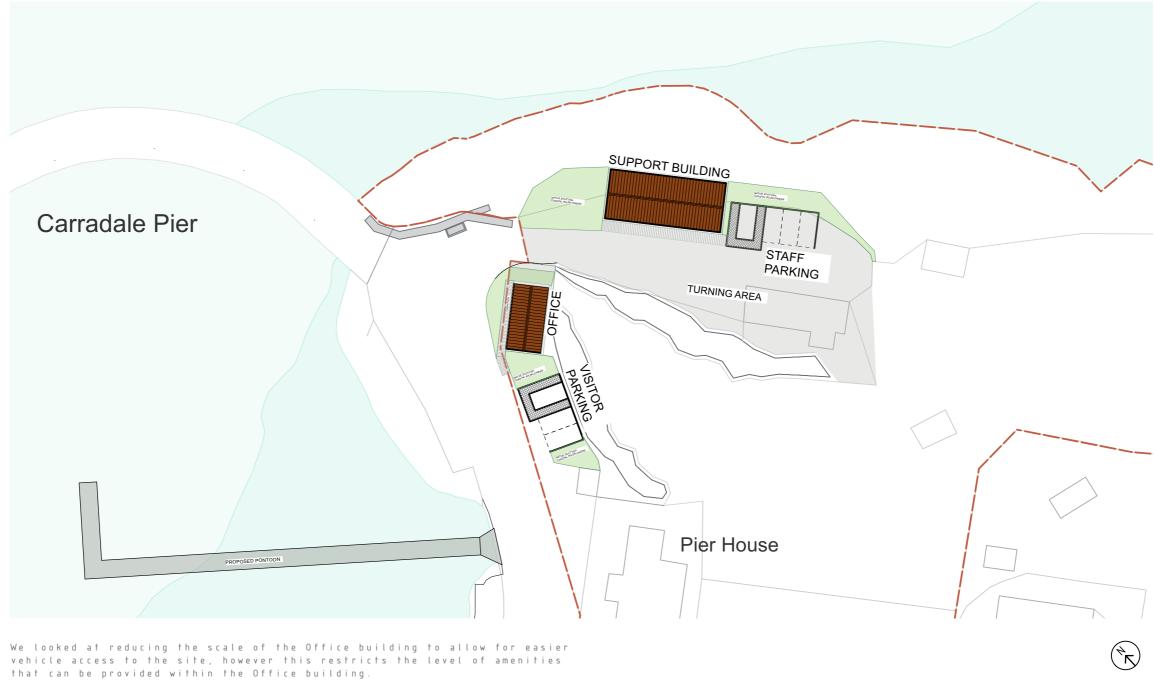


future access to the rear of the site.

CARRADALE HARBOUR Masterplan Option 3



CARRADALE HARBOUR Masterplan Option 4



CARRADALE HARBOUR Masterplan Option 5

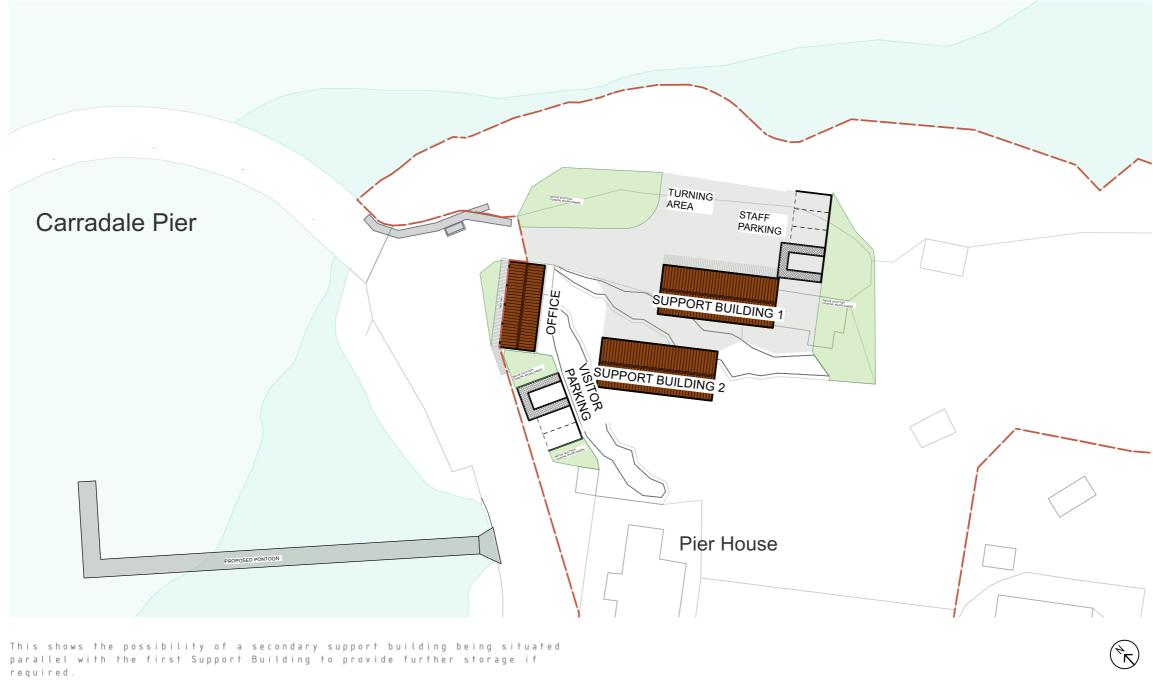


## CARRADALE HARBOUR Masterplan Option 6

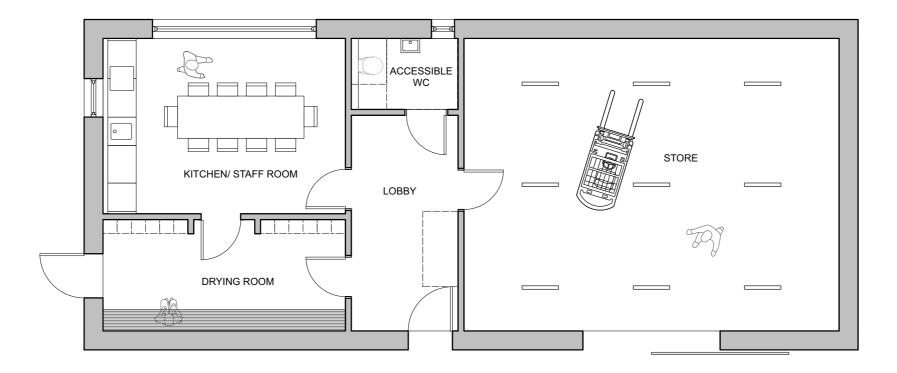


Building. The turning space is situated at the front of the site and Support Building, which could block views of the gable to the harbour frontage.

CARRADALE HARBOUR Masterplan Option 7



CARRADALE HARBOUR Support Building Option 1

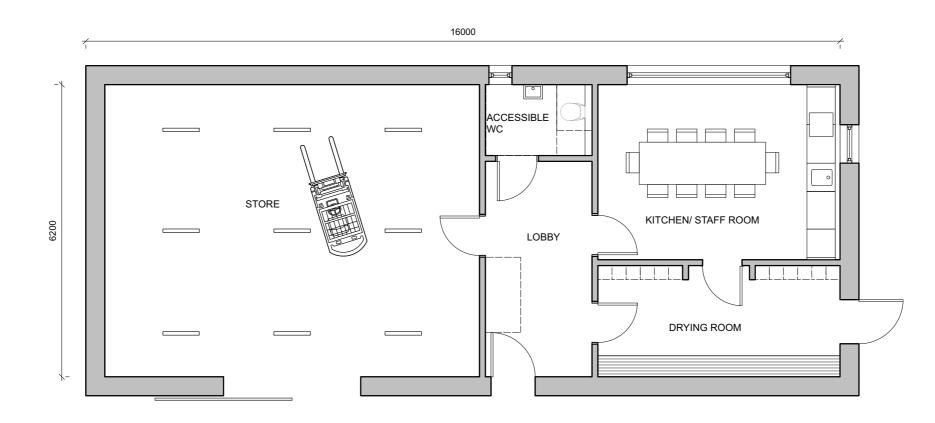


Total Area: 96.72sqm

Store: 49.3sqm Staff Room/ Kitchen: 19.10sqm Drying Room: 12.13sqm Lobby: 10.36sqm Accessible WC: 3,41sqm

This option shows the staff facilities facing the harbour. The staff facilities has a window in the gable onlooking the harbour which allows the building to interact with and add interest to the harbour front.

CARRADALE HARBOUR Support Building Option 2

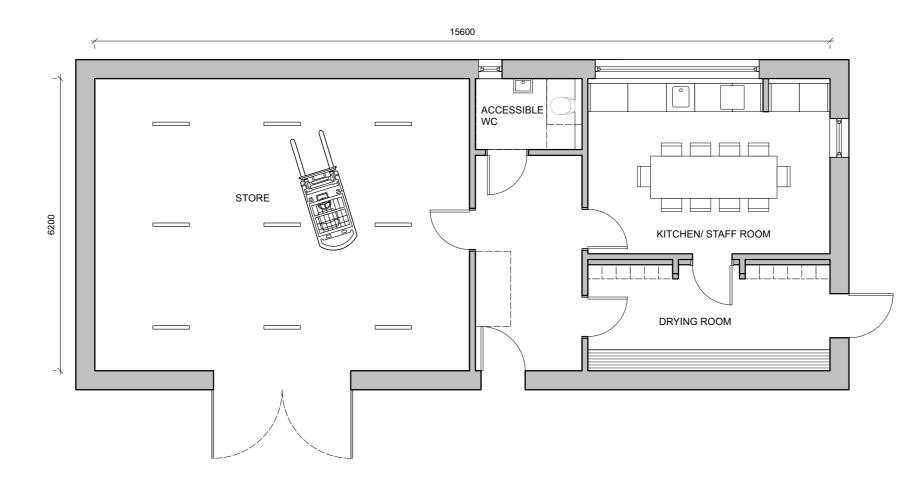


Total Area: 96.72sqm

Store: 49.3sqm Staff Room/ Kitchen: 19.10sqm Drying Room: 12.13sqm Lobby: 10.36sqm Accessible WC: 3,41sqm

This option shows the store room to the left side of the building and the staff facilities to the right. This option has a solid hard gable to the harbour

CARRADALE HARBOUR Support Building Option 3



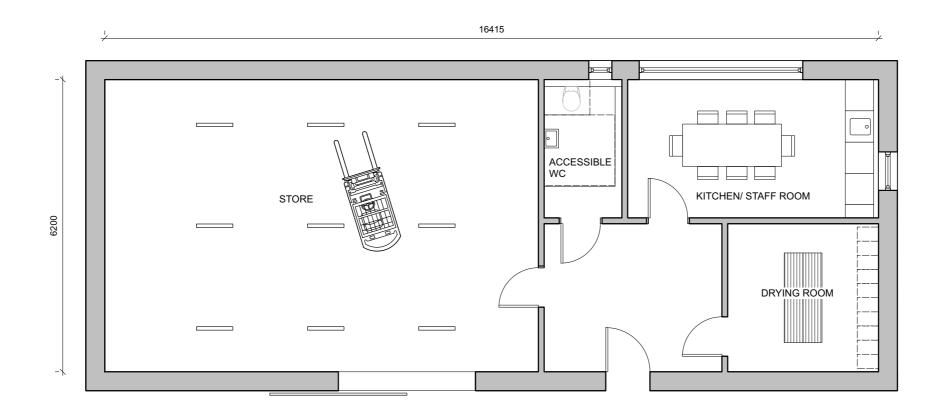
Total Area: 96.72sqm

Store: 49.3sqm Staff Room/ Kitchen: 19.10sqm Drying Room: 12.13sqm Lobby: 10.36sqm Accessible WC: 3,41sqm

This option shows a larger run of kitchen units in the staff facilities and smaller drying room space

AN STUDIO

CARRADALE HARBOUR Support Building Option 4

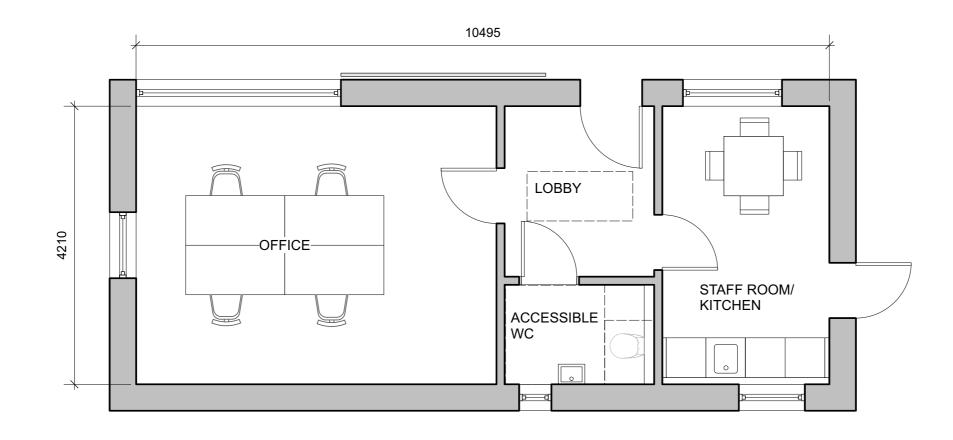


Total Area: 101.77sqm

Store: 57.04sqm Staff Room/ Kitchen: 15.62sqm Drying Room: 10.05sqm Lobby: 11.86sqm Accessible WC: 3.41sqm

This option shows a narrower and longer sized building format,

CARRADALE HARBOUR Office Option 1



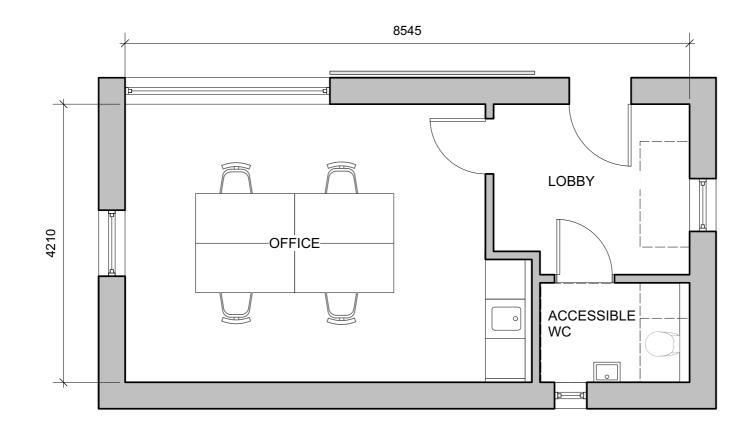
Total Area: 44.18sqm

Office: 22.47sqm Lobby: 5.85sqm Staff Room/Kitchen: 10.65sqm Accessible WC: 3.41sqm

This option shows a medium sized staff room/ kitchen which allows the building to be set back from the site entrance allow easier access to the site

Address: Studio 4–2, 996 Pollokshaws Road, Queens Park, Glasgow, G41 2HA Tel: 0141 632 0351 Web: www.annnisbet.com Email: studio@annnisbet.com AllRightsReserved. All information remains the property of the Architect. It can not be used or reproduced without the written permission of Ann Nisbet Ltd. Document produced by Ann Nisbet Ltd. Registered Office: 27 Ingram Street, Glasgow, G1 1HA. Registration Number: 456443.

AN STUDIO CARRADALE HARBOUR Office Option 2



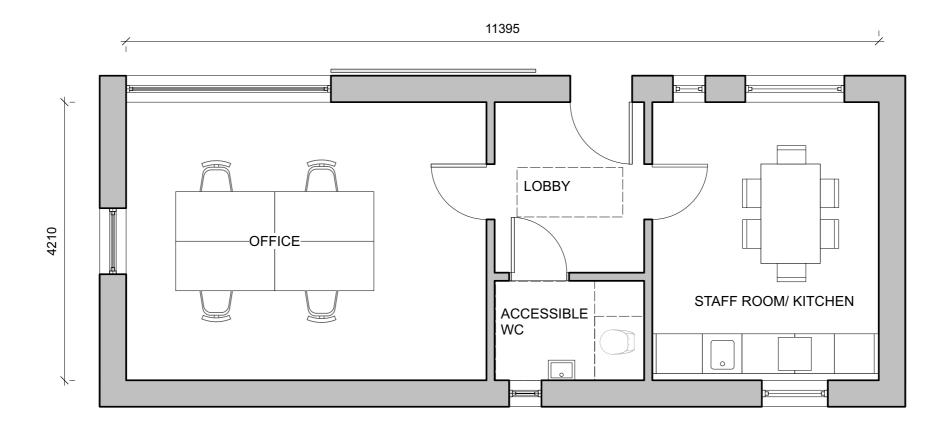
Total Area: 35.98sqm

Office: 24.27sqm Lobby: 7.41sqm Accessible WC: 3.41sqm

This option shows a small kitchenette in the office which reduces the length of the building further to allow easier access to the entrance of the site

AN STUDIO

CARRADALE HARBOUR Office Option 3

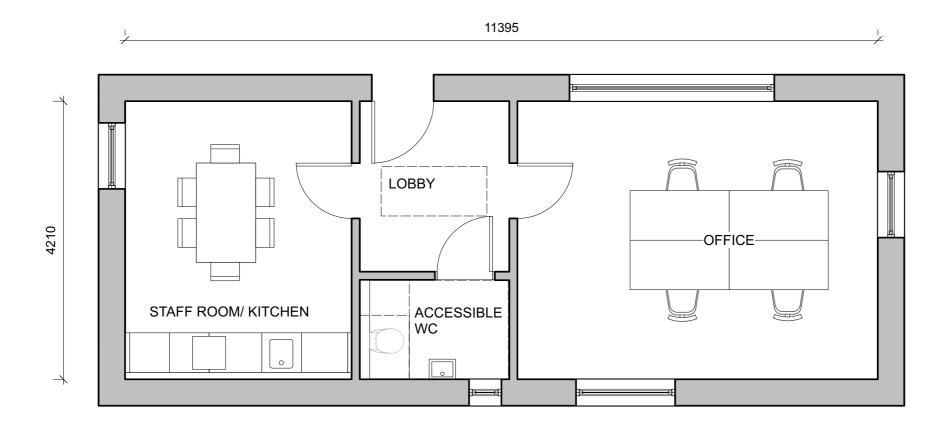


Total Area: 44.97sqm

Office: 22.97sqm Lobby: 5.85sqm Staff Room/ Kitchen: 14.44sqm Accessible WC: 3.41sqm

This option shows a larger scale staff room/ kitchen facilities, but reduces access to the entrance of the site.

CARRADALE HARBOUR Office Option 4

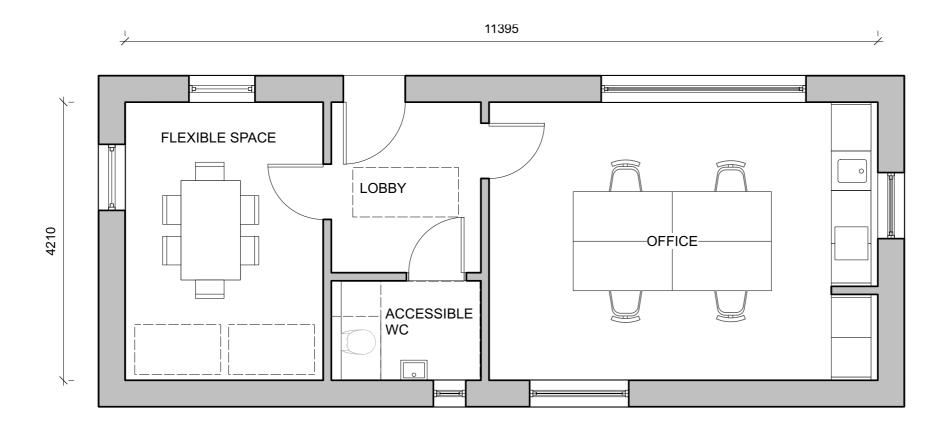


Total Area: 44.97sqm

Office: 22.97sqm Lobby: 5.85sqm Staff Room/ Kitchen: 14.44sqm Accessible WC: 3.41sqm

This option shows the office space located closer to the support building and the kitchen/ staff room situated to the visitor parking

CARRADALE HARBOUR Office Option 5

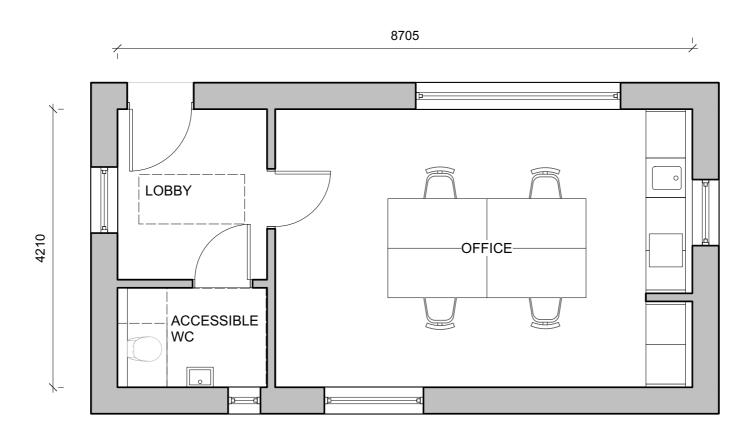


Total Area: 44.97sqm

Office: 22.97sqm Lobby: 5.85sqm Flexible Space: 14.44sqm Accessible WC: 3.41sqm

This option shows a flexible/ meeting room space in the office building.

CARRADALE HARBOUR Office Option 6



Total Area: 36.64sqm

Office: 26.59sqm Lobby: 5.85sqm Accessible WC: 3.41sqm

This option reduces the length of the building further to allow easier access to the entrance of the site